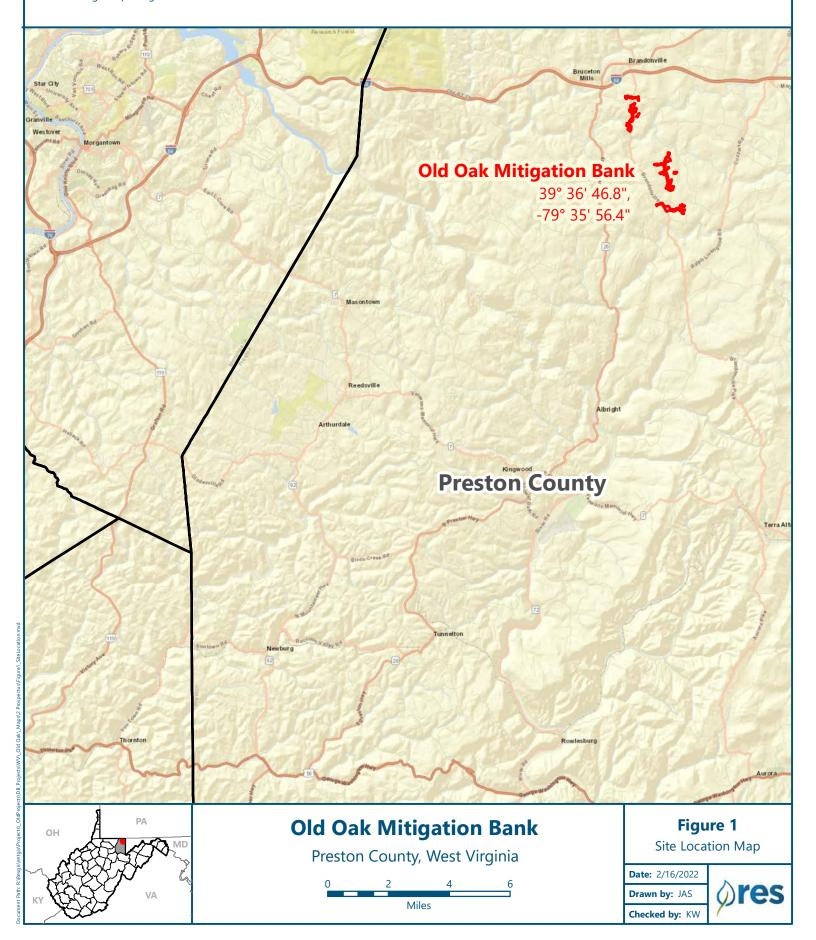
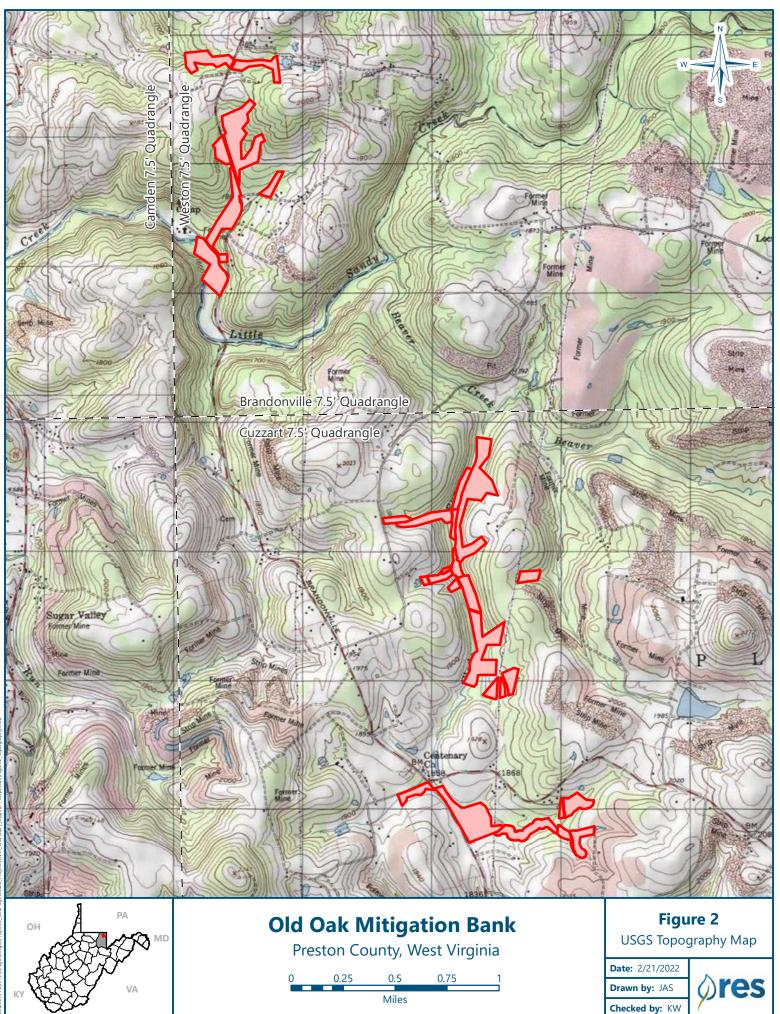
Directions from Interstate 79

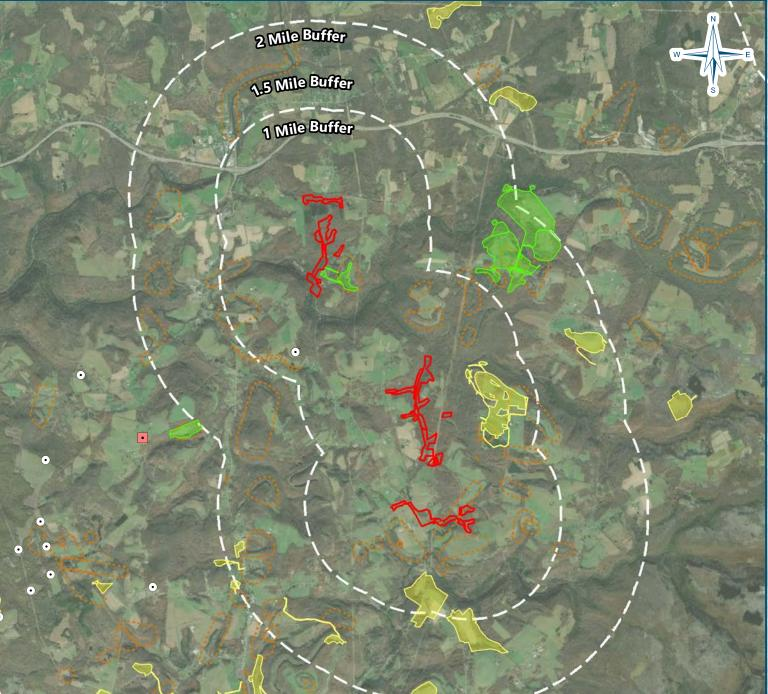
(1) Take the exit for I-68 towards Cumberland (Exit 148).

(2) Drive 23 miles and take exit for WV-26 toawards Brucetone Mills (Exit 23). Turn Left off exit (1.5 miles).

(3) Turn right onto Brandonville Pike/Church Street (4.3 miles): Turn right onto Gee Lick Rd (1.6 mi); turn left on Spiker Road (0.4 miles); at left-hand bend in road, continue straight to parking area at destination







Oil and Gas Infrastructure •

•



Active Well

Plugged

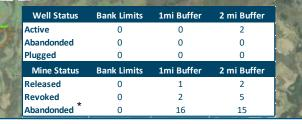
Abandoned Well

Mining Areas



Mining Permits





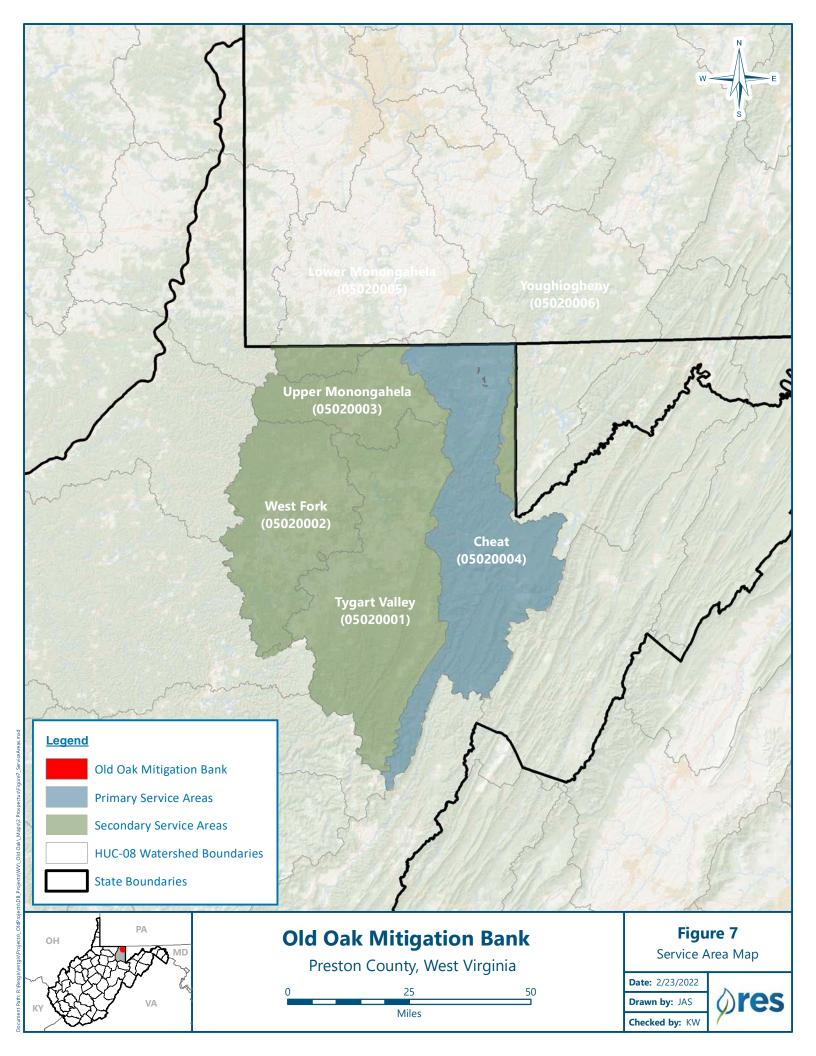
Note: Oil and gas infrastructure data wer ned from WVDEP in December 2021. Property boundaries are illustrated here for assessment purposes only and do not constitute survey-quality information. The aerial basemap was obtained from





Miles





Legend

Old Oak Mitigation Bank

Project Parcels

Proposed Stream Mitigation

Level 1 Mitigation (12,288 +/- LF)

Level 3 Mitigation (2,433 +/- LF)

Enhancement (8,532 +/- LF)

Preservation (21,356 +/- LF)

No Work

Streams

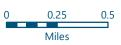
NWI Wetlands (6.42 acres)

Note: Property boundaries are illustrationd here for assessment purposes only and do not constitute survey-quality information. Stream lines were modified from ArcHydro delineations. Stream and wetland numbers are estimates based off destop review. The aerial basemap was obtained from ESRI.



Old Oak Mitigation Bank

Preston County, West Virginia





Checked by: KW

